

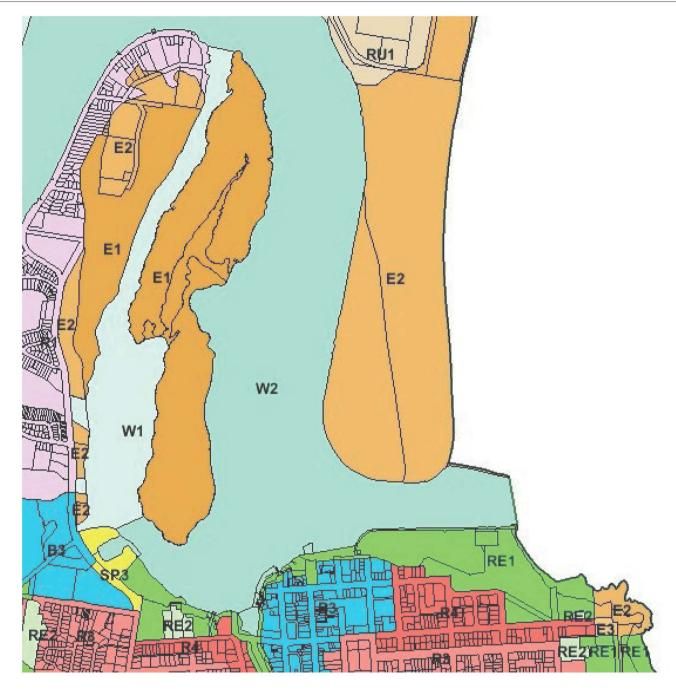
LEGEND

| | Study Area |
|-----|---|
| | Nature Reserves administered by OEH. Excluded from PoM |
| 1 | Settlement Point Ferry to North Shore |
| 2 | Settlement Point Reserve |
| 3 | Sails Resort/ Port Maquarie Marina |
| 4 | Trailer Parking and Boat Ramp |
| 5 | Bowling Club and Croquet Lawns |
| 6 | Swing Moorings |
| 7 | Sea Rescue |
| 8 | Scouts |
| 9 | Country Comfort Motel |
| 10 | Public Jetty/ Pontoon (Council) and Pump-out |
| 11 | Plaza Car Park Site |
| 12 | Hastings River Fisherman's Co-operative |
| 13 | Maritime Museum (Pilot's Boatshed) |
| 14 | Commercial Moorings |
| 15 | Lady Nelson Wharf |
| 16 | Royal Hotel |
| 17) | Allman's Hill |
| 18 | Mrs York's Garden |
| 19 | Gaol Point/ Lion's Park and Lookout |
| 20 | Breakwall Tourist Park |
| 21 | Regional Skate Park |
| | |
| | Major Precincts - Settlement Point |

- Marina Precinct
- Town Green (Town Green to Kooloonbung Creek)
- Beach Green (Marine Park and Town Beach)

Illustration No. 1 02.12.2014





B1 Neighbourhood Centre Local Centre Commercial Core

Zone





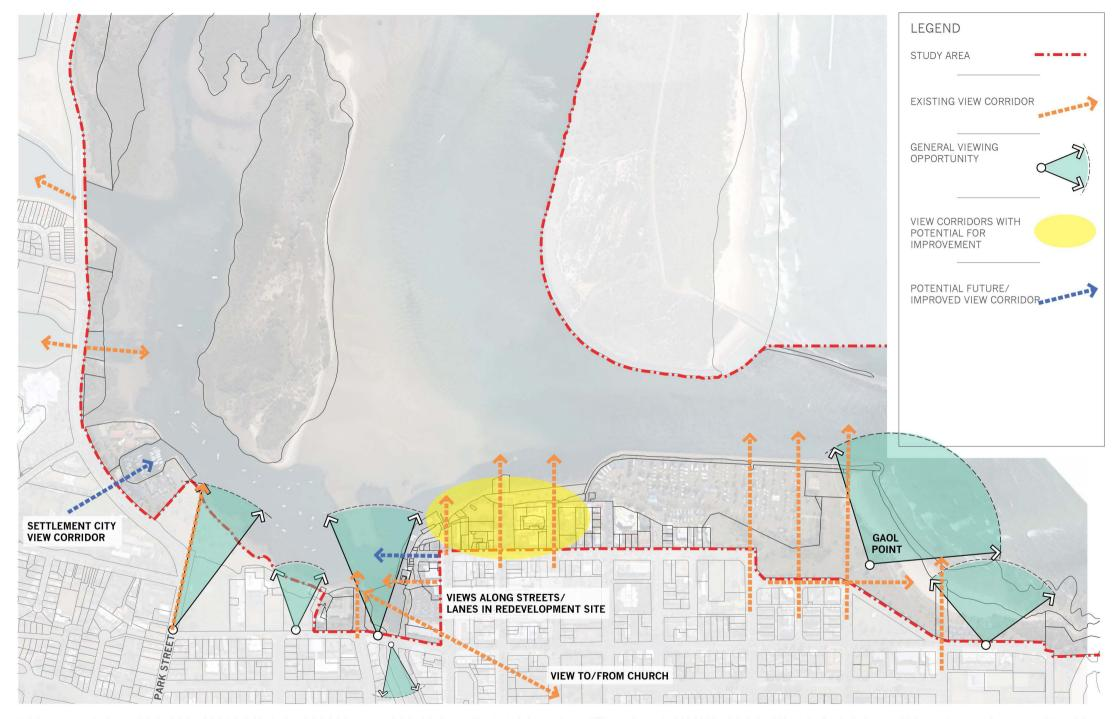


Illustration No. 3 02.12.2014





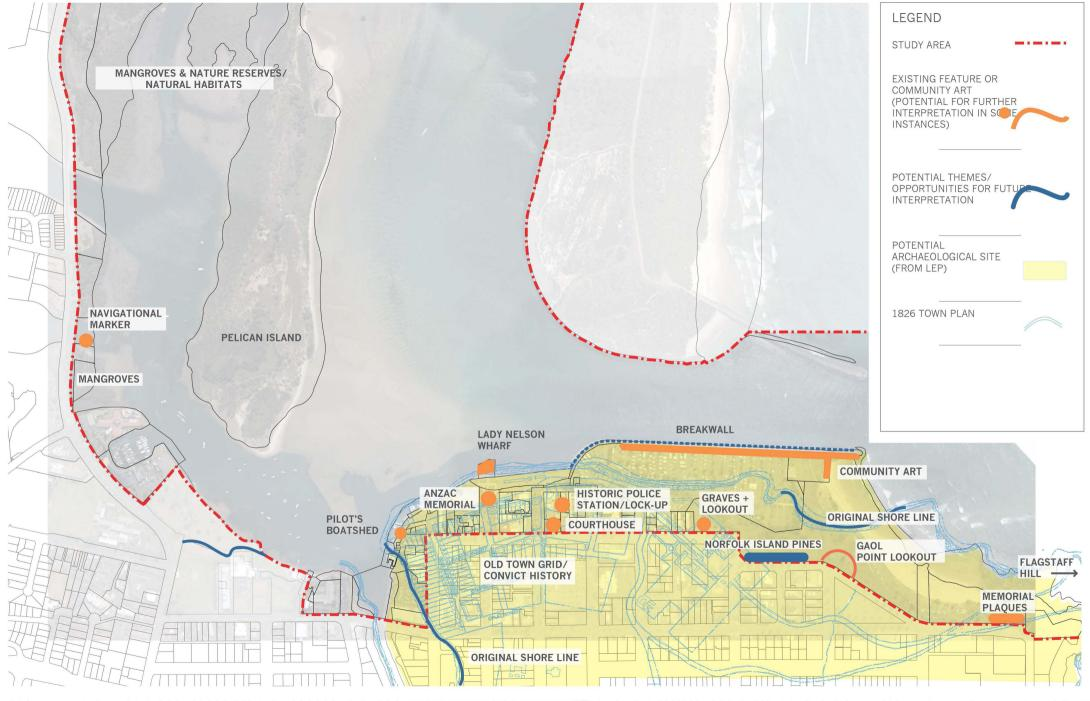


Illustration No. 4 02.12.2014



ART AND INTERPRETATION: EXISTING AND FUTURE OPPORTUNITIES

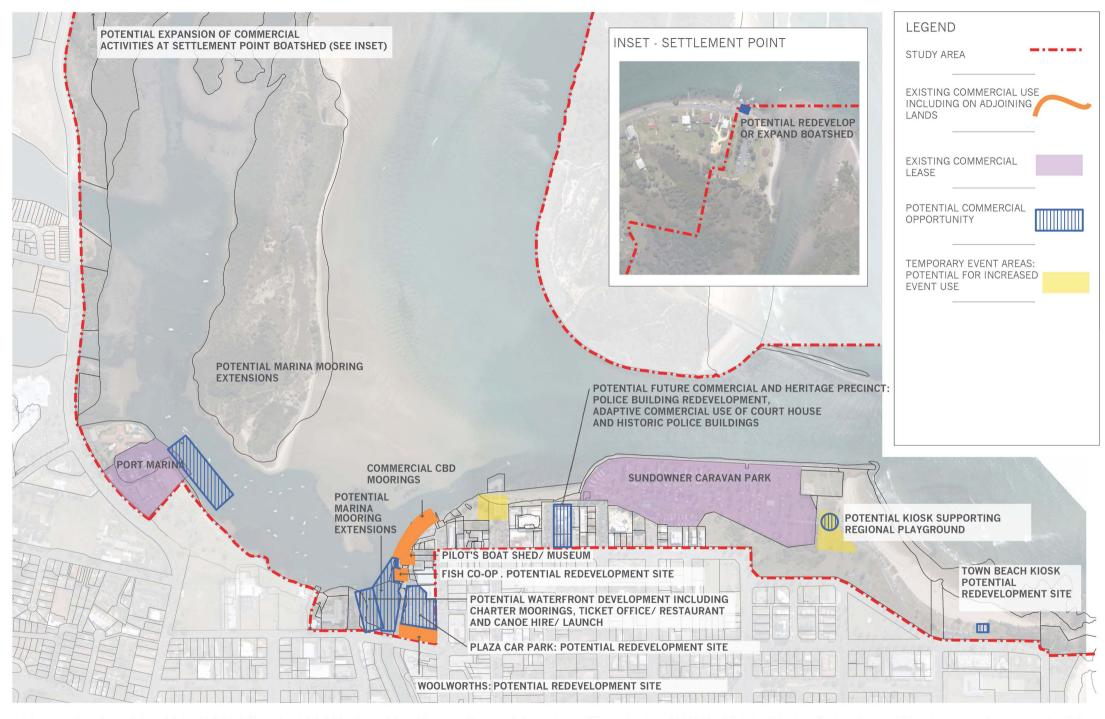


Illustration No. 5 02.12.2014



COMMERCIAL ACTIVITIES: EXISTING AND FUTURE OPPORTUNITIES

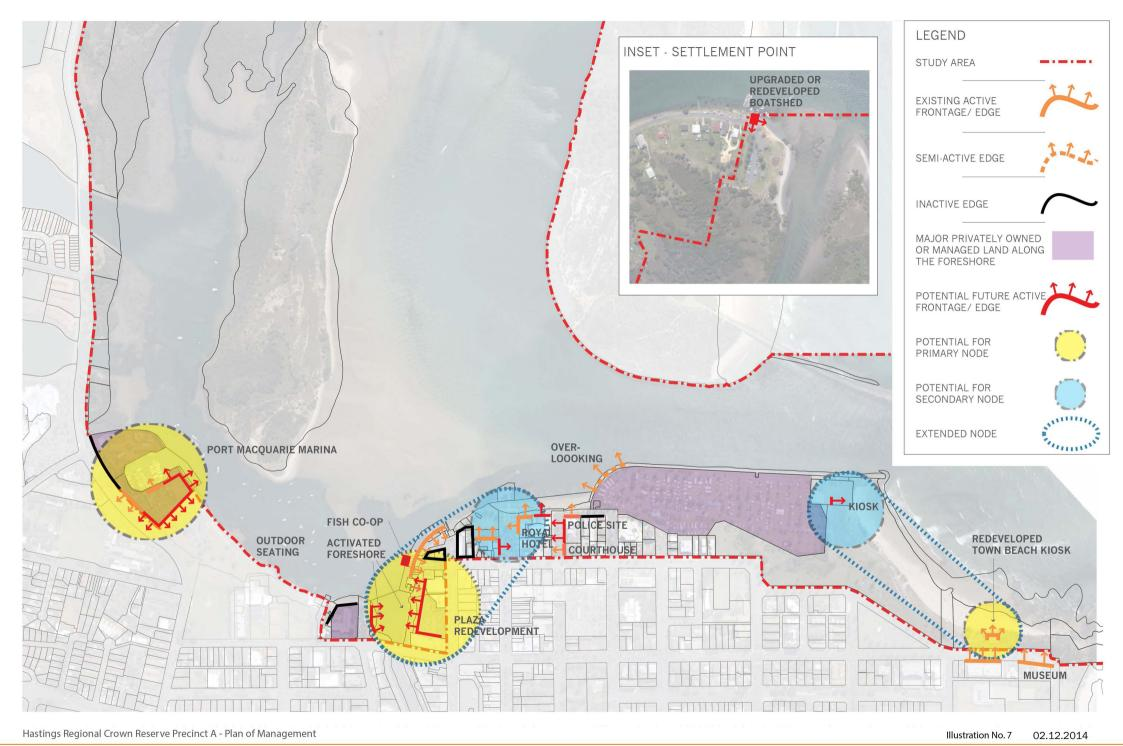


| LEGEND | |
|--------|--------------------------------------|
| | Study Area |
| | Indicative Boating Route |
| | PROPOSED PUBLIC BOATING WHARFS |
| 1 | Settlement Point |
| 2 | North Shore Reserve |
| 3 | Maria River Regional Crown Reserve |
| 4 | Sails Resort / Port Macquarie Marina |
| 5 | Westport Park |
| 6 | Kooloonbung Creek |
| 7 | Commercial Moorings Site |
| 8 | Fish Co-op |
| 9 | Lady Nelson Wharf |

WATER-BASED RECREATION: PROPOSED PUBLIC BOATING NETWORK

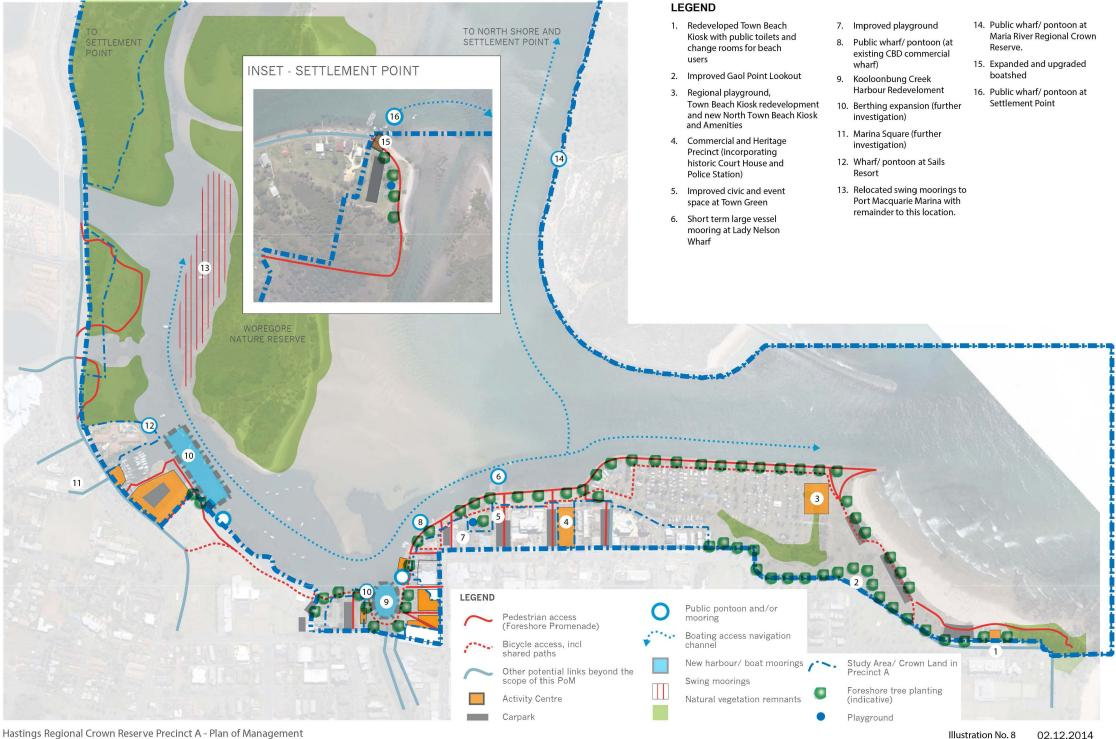
Illustration No. 6 02.12.2014





ACTIVE AND INACTIVE EDGES: FUTURE OPPORTUNITIES





Strategic 7 Year Plan

